Monroe A. Miller, Jr. 2200 Camp Branch Road Waynesville, NC 28786 December 2, 2021

Subject: Busted! Greg Wishart, Browning Branch, Illicit Dumping into Neighbor's Creek.

Greg Wishart was busted for Illicit Discharge, i.e. trespass into a neighboring homeowners property, by digging two (2) culverts and dumping whatever into her creek.

What kind of guy is this? The same guy that's involved with the new 14-unit apartment complex (passed by the Town of Waynesville Planning Board on 11/15/2021). What's he gonna do there?

See on www.haywoodtp.net

UPDATE! Becky Johnson unwittingly adds Dan Womack to this ever growing list. James Weaver "Kirk" Kirkpatrick the III has Fingerprints all over the Richmond Development Project, and Elizabeth Teague / Byron Hickox are once again complicit. 9/10/2021. 11/28/2021...

or

https://www.haywoodtp.net/pubII/211202aKirkpatrickFingerprints.pdf

The following is a chronology of events.

- This piece starts with calling Greg Wishart out on 9/29/2021, by sending Elizabeth Teague and Byron Hickox a Request for Public Information, entitled: <u>Request for Public Information Culverts placed on</u> parcel 8604-94-6707 by Greg Wishart.
- This lay dormant for a long while, until I made another Request for Public Information requesting any and all emails to and from **Elizabeth Teague** and **Byron Hickox** relating to the Queen Development.
- The following email was discovered in the treasure trove of email's I finally received from the Town of Waynesville, this one from **Byron Hickox** to **Elizabeth Teague**.

Subject: Browning Branch

Date: Fri, 15 Oct 2021 14:49:30 -0500

From: Byron Hickox

To: Elizabeth Teague <eteague@waynesvillenc.gov>

CC: Olga Grooman <ogrooman@waynesvillenc.gov>

Elizabeth,

According to Greg Wishart, the pipe that Olga and I found on the Browning Branch site has been removed. Mr. Wishart had the pipe removed on Wednesday, October 13, 2021 and had the area seeded with grass and covered with straw.

I will confirm this with a site visit next week.

Byron

Byron Hickox | Land Use Administrator Town of Waynesville, NC 9 South Main Street, Suite 110 | Waynesville, NC 28786 828-452-0401 (O) | 828-734-3946 (C) bhickox@waynesvillenc.gov | www.waynesvillenc.gov

Pursuant to North Carolina General Statutes Chapter 132, Public Records, this electronic mail message and any attachments hereto, as well as any electronic mail message(s) sent in response to it, may be considered public record and as such are subject to request and review by anyone at any time.

- I sent another Request for Public Information, this time regarding Byron Hickox's email.
- I received a report from Olga Grooman on 11/30/2021, the contents of an ILLICIT DISCHARGE/CONNECTION REPORTING FORM, indicating they discovered one (1) pipe, and had Greg Wishart remove it.
- I returned a marked up copy of this report back to **Elizabeth Teague**, reminding her that there were two (2) culverts buried, not one, and to send **Byron Hickox** back to the site and look harder.

All of these documents are included here, so make a bowl of popcorn, relax and enjoy.

You know, for all that **Elizabeth Teague** and **Byron Hickox** have done for the Town of Waynesville, I would think that the Aldermen would make a motion to hand these two people pink slips.

Monroe A. Miller, Jr. Haywood County Taxpayer.

LetsGoBrandon

Monroe A. Miller, Jr. 2200 Camp Branch Road Waynesville, NC 28786 September 29, 2021

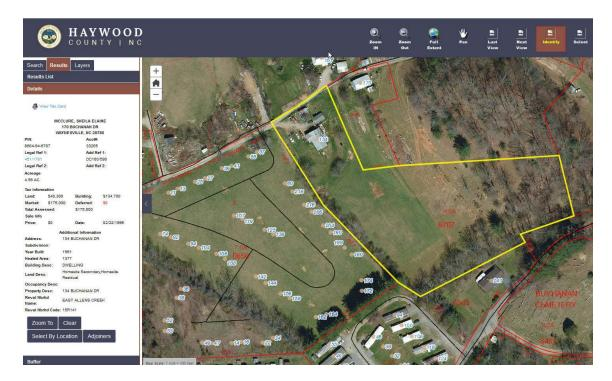
To: Elizabeth Teague, Byron Hickox.

Subject: Request for Public Information - Culverts placed on parcel 8604-94-6707 by Greg Wishart.

During the current process of developing Browning Branch, LLC, Greg Wishart supervised the installation of two (2) culverts, for what purpose is unknown, and in doing so, disturbed the property at parcel 8604-94-6707, by digging on the adjacent owners property with a crew of Mexicans without their permission. I therefore request the following Public Information:

- Drawings submitted by Browning Branch, LLC, CF and D, LLC, Greg Wishart, Marek Hevier, or whoever the [expletive deleted] else who files drawings to the Town of Waynesville. The drawings should state the purpose of the culverts.
- There are two (2) culverts, both located on the parcel 8604-94-6707. They are separated by a distance of about twenty (20) feet. The developer made an attempt to disguise these culverts. Both are located in dense vegetation.
- Please supply the approval for the Mexican crew to have dug trenches on parcel 8604-94-6707, supplied either by you, Byron Hickox, or whoever on the owners parcel without their permission.
- If no drawings were submitted by Browning Branch, LLC, CF and D, LLC, Greg Wishart, Marek Hevier, or whoever the [expletive deleted] else who files drawings, please provide the letter of reprimand, and the penalty fee issued by you or Byron Hickox.

If you are unclear as to the location of these culverts, I took some pictures the other day which may assist you.




Parcel 8604-94-6707 is adjacent to the Lake Buchanan Development, on the eastern side of the development. On that boundary, there is a creek. The creek is on the owners property. It is their creek. The location of the culverts are along the creek, starting from the gravel road, moving southwest, and dump into the creek. There are some trees and heavy vegetation. It is there where I photographed one of the two culverts.



As we started walking along the creek from the gravel road, we came across a stake. Looked to me like a property stake, with a little orange flag. It was located at the creek. Behind the stake/flag, are a row of nice little bushes, the same kind of bushes that line the road at the entrance to Lake Buchanan Development, separating Deavers Right of Way from the entrance.

Behind the row of bushes, you can see Greg Wishart's grading job, where he has elevated the property where the homes are located by a considerable amount. I wonder how much \$\$ he sank into that.



As we walked further up the creek (without a paddle), there was another property stake.



Here is the view from near the gravel road, looking up the creek.



Here is the (buried) culvert poking out of the ground, well into the creek area. It appears to be black plastic culvert pipe, about 12" diameter, I would guess.



Here is a tighter shot.



Tighter shot yet, the culvert in all its glory.

If you cannot provide any of the information I have made in this Request for Public Information, I suggest you get Byron Hickox to get a little maintenance crew together, go out to the site, and CAP OFF both of these culverts.

If you are too busy to communicate to Byron Hickox about him scheduling a crew to go out, let me know, and I will go out myself and CAP these [expletive deleted] culverts OFF.

Monroe A. Miller, Jr.

Subject: Browning Branch Date: Fri, 15 Oct 2021 14:49:30 -0500 From: Byron Hickox To: Elizabeth Teague <eteague@waynesvillenc.gov> CC: Olga Grooman <ogrooman@waynesvillenc.gov>

Elizabeth,

According to Greg Wishart, the pipe that Olga and I found on the Browning Branch site has been removed. Mr. Wishart had the pipe removed on Wednesday, October 13, 2021 and had the area seeded with grass and covered with straw.

I will confirm this with a site visit next week.

Byron

Byron Hickox | Land Use Administrator Town of Waynesville, NC 9 South Main Street, Suite 110 | Waynesville, NC 28786 828-452-0401 (O) | 828-734-3946 (C) bhickox@waynesvillenc.gov | www.waynesvillenc.gov

Pursuant to North Carolina General Statutes Chapter 132, Public Records, this electronic mail message and any attachments hereto, as well as any electronic mail message(s) sent in response to it, may be considered public record and as such are subject to request and review by anyone at any time.

Subject: Request for Public Information - "Pipe". #1

- Date: Sun, 28 Nov 2021 09:52:48 -0500
- From: Monroe Miller
- To: Byron Hickox

 bhickox@waynesvillenc.gov>, Olga Grooman <ogrooman@waynesvillenc.gov>
- CC: Rob Hites <rhites@waynesvillenc.gov>, Elizabeth Teague <eteague@waynesvillenc.gov>, Jesse Fowler <jfowler@waynesvillenc.gov>, Martha Bradley <martha@sosharpe.com>

Mr. Hickox and Ms. Grooman,

Please review the email you sent to Teague on 10/15/2021.

Subject: Browning Branch Date: Fri, 15 Oct 2021 14:49:30 -0500 From: Byron Hickox To: Elizabeth Teague <eteague@waynesvillenc.gov> CC: Olga Grooman <ogrooman@waynesvillenc.gov>

Elizabeth,

According to Greg Wishart, the pipe that Olga and I found on the Browning Branch site has been removed. Mr. Wishart had the pipe removed on Wednesday, October 13, 2021 and had the area seeded with grass and covered with straw.

I will confirm this with a site visit next week.

Byron

Byron Hickox | Land Use Administrator Town of Waynesville, NC 9 South Main Street, Suite 110 | Waynesville, NC 28786 828-452-0401 (O) | 828-734-3946 (C) bhickox@waynesvillenc.gov | www.waynesvillenc.gov

Pursuant to North Carolina General Statutes Chapter 132, Public Records, this electronic mail message and any attachments hereto, as well as any electronic mail message(s) sent in response to it, may be considered public record and as such are subject to request and review by anyone at any time.

Please provide any and all information about this "pipe" that you and Olga "found" on the Browning Branch site. Additionally, any information that you have (documents, photos, etc.) when you and Olga visited the site the following week.

Thank you,

Monroe A. Miller, Jr.

[Editor's Note: The following is a scanned copy of the ILLICIT DISCHARGE/CONNECTION REPORTING FORM I was presented with by Olga Grooman. It contains my mark-ups of problems contained within the form].

Contact Phone Number: (828) 356-1172 Date and Time Reported: 10/11/2021 9/2 9/2021 Discharge/Connection Information Property/Address: 74 Katka Loop, Waynesville, NC 28786 Owner's Name: Browning Branch Owner's Address: 4365 Arnold Avenue, Naples, FL 3410 Owner's Contact: Greg Wishart 828-646-1470 or gw868808@gmail.com How Long since Last Rainfall: Bating Now 0-2 Days 3 or more Days Pipe Outfall Gutter Solid (Continuous) Intermittent (Occasional) Pipe Outfall Gutter Stream/Water Body Transitory (Prior Spill) Septic System Spill Storm Sewer Other: 'Add descriptions of discharge/source and attach to this form Other: Storm Drain 'Add descriptions of discharge/source and attach to this form Other: Was a pholo taken? Yes No If yes, attach photos. (2) Describe Odor: Yes No Yes No	9/29/2021 Discharge/Connection Information Property/Address: 74 Katka Loop, Waynesville, NC 28786 Owner's Address: 4365 Arnold Avenue, Naples, FL 341 Owner's Contact: Greg Wishart 828-646-1470 or gw868808@gmail.com How Long since Last Rainfall: Baining Now @-2-2 Days] 3 or more Days Publing (Fluctuating) [Transitory (Prior Spill)] If possible, identify the source of the discharge* Potential for Discharge to enter Into: @ Spile	Inspecto	r Information
9/2 9/2021 Discharge/Connection Information Property/Address: 74 Katka Loop, Waynesville, NC 28786 Owner's Name: Browning Branch Owner's Address: 4365 Attnold Avenue, Naples, FL 3410 Owner's Contact: Greg Wishart 828-646-1470 or gw868808@gmail.com How Long since Last Rainfall: Nature of Discharge or Flow: Baining Now 0-2 Days 3 or more Days Pipe Outall Gutter Scid (Continuous) Intermittent (Occasional) Pipe Outall Gutter Scid (Continuous) Transtory (Prior Spill) If possible, identify the source of the discharge* Potential for Discharge to enter into: Pipe Outall Sanitary Wastewater Ditch Wetland Stream/Water Body Sanitary Mastewater Other: Storm Drain 'dd descriptions of discharge/source and attach to this form 'Add descriptions of discharge/source and attach to this form Other: Was a photo taken? [? Yes] No If yes, attach photos. (2) Describe Odor: [None Musty Roten Eggs (Suphur) Rancid/Sour Milk Sewage Gas/Petroleum Cooking Oli Other: Cooking Oli Other: (2) Describe Clarity:	9/29/2021 Discharge/Connection Information Property/Address: 74 Katka Loop, Waynesville, NC 28786 Owner's Address: 4365 Arnold Avenue, Naples, FL 341 Owner's Contact: Greg Wishart 828-646-1470 or gw868808@gmail.com How Long since Last Rainfall: Baining Now @-2-2 Days] 3 or more Days Publing (Fluctuating) [Transitory (Prior Spill)] If possible, identify the source of the discharge* Potential for Discharge to enter Into: @ Spile	e: Byron Hickox, Olga Grooman	
Discharge/Connection Information Property/Address: 74 Katka Loop, Waynesville, NC 28786 Owner's Name: Browning Branch Owner's Address: 4365 ArnOld Avenue, Naples, FL 3410 Owner's Contact: Greg Wishart 828-646-1470 or gw868808@gmail.com How Long since Last Rainfall: Solid (Continuous) Intermittent (Occasional) Raining Now O-2 Days 3 or more Days Pulsing (Fluctuating) Transitory (Prior Spill) If possible, identify the source of the discharge* Potential for Discharge to enter Into: Potential for Discharge to enter Into: Split b, identify the source of the discharge* Other: Stream/Water Body Sanitary Wastewater Ditch Wetland Split System Storm Drain 'Wetland Storm Sever Other: Storm Drain 'Add descriptions of discharge/source and attach to this form Other: Mas a photo taken? ? Yes No If yes, attach photos. Direct Connection to pipe/inlet? Yes No No a photo taken? ? Yes No If yes, attach photos. (2) Describe Odor: Cloady Opaque Sheen Gray (2) Describe Color: Cloady Opaque Sheen Gray (2) Describe Color:<	Discharge/Connection Information Property/Address: 74 Katka Loop, Waynesville, NC 28786 Owner's Name: Browning Branch Owner's Address: 4365 Arnold Avenue, Naples, FL 341 Owner's Contact: Greg Wishart 828-646-1470 or gw868808@gmail.com How Long since Last Rainfall: Solid (Continuous) Intermittent (Occasional) Raining Now O-2 Days 3 or more Days Publing (Fluctuating) Transitory (Prior Spill) If possible, Identify the source of the discharge* Potential for Discharge or enter Into: Stream/Water Body Sanitary Wastewater Other Stream/Water Body Stream/Water Body Sanitary Wastewater Other: Storm Drain Storm Sever Other: Storm Drain 'Add descriptions of discharge/source and atch to this form Other: Was a photo taken? I'ves I'vo I'ves I'vo I'ves I'ves I'vo I'ves I'	act Phone Number: (828) 356-1172	Date and Time Reported:
Owner's Name: Browning Branch Owner's Address: 4365 Arnold Avenue, Naples, FL 3410 Owner's Address: 4365 Arnold Avenue, Naples, FL 3410 Owner's Address: 4365 Arnold Avenue, Naples, FL 3410 Owner's Address: 4365 Arnold Avenue, Naples, FL 3410 Owner's Address: 4365 Arnold Avenue, Naples, FL 3410 Owner's Address: 4365 Arnold Avenue, Naples, FL 3410 Owner's Address: 4365 Arnold Avenue, Naples, FL 3410 Owner's Address: 4365 Arnold Avenue, Naples, FL 3410 Owner's Address: 4365 Arnold Avenue, Naples, FL 3410 Owner's Address: 4365 Arnold Avenue, Naples, FL 3410 Owner's Address: 4365 Arnold Avenue, Naples, FL 3410 Owner's Address: 0 Dischage or Flow: Plusing (Fluctuating) Transitory (Prior Spill) Pulsing (Fluctuating) Transitory (Prior Spill) Storm Sewer Other: Storm Sewer Other: Add descriptions of discharge/source and attach to this form Other: Was water flow observed? Yes No Breact Connection to pipe/inlet? Yes No Breact Monte Gas/Petroleum Cooking Oil Obsecribe Colo	Owner's Name: Browning Branch Owner's Address: 4365 Arnold Avenue, Naples, FL 341 Owner's Contact: Greg Wishart 828-646-1470 or gw868808@gmail.com How Long since Last Rainfall: Baining Now Overa's Address: 4365 Arnold Avenue, Naples, FL 341 Image: Contact: Greg Wishart 828-646-1470 or gw868808@gmail.com Intermittent (Occasional) Image: Contact: Greg Wishart 828-646-1470 or gw868808@gmail.com Intermittent (Occasional) Image: Contact: Greg Wishart 828-646-1470 or gw868808@gmail.com Intermittent (Occasional) Image: Contact: Greg Wishart 828-646-1470 or gw868808@gmail.com Intermittent (Occasional) Image: Contact: Greg Wishart 828-646-1470 or gw868808@gmail.com Intermittent (Occasional) Image: Contact: Greg Wishart 828-646-1470 or gw868808@gmail.com Intermittent (Occasional) Image: Contact: Greg Wishart 828-646-1470 Potential for Discharge or Flow: Split Gutter Strem Contact Body Intermittent (Occasional) Split System Ditch Strem Matter Body Wetland Split System Other: Other: Other: Other: 'Add descriptions of discharge/source and attach to this form Other: Other: Other:	Discharge/Co	
Owner's Name: Browning Branch Owner's Address: 4365 Arnold Avenue, Naples, FL 3410 Owner's Address: 4365 Arnold Avenue, Naples, FL 3410 Owner's Address: 4365 Arnold Avenue, Naples, FL 3410 Owner's Address: 4365 Arnold Avenue, Naples, FL 3410 Owner's Address: 4365 Arnold Avenue, Naples, FL 3410 Owner's Address: 4365 Arnold Avenue, Naples, FL 3410 Owner's Address: 4365 Arnold Avenue, Naples, FL 3410 Owner's Address: 4365 Arnold Avenue, Naples, FL 3410 Owner's Address: 4365 Arnold Avenue, Naples, FL 3410 Owner's Address: 4365 Arnold Avenue, Naples, FL 3410 Owner's Address: 4365 Arnold Avenue, Naples, FL 3410 Owner's Address: 0 Dischage or Flow: Plusing (Fluctuating) Transitory (Prior Spill) Pulsing (Fluctuating) Transitory (Prior Spill) Storm Sewer Other: Storm Sewer Other: Add descriptions of discharge/source and attach to this form Other: Was water flow observed? Yes No Breact Connection to pipe/inlet? Yes No Breact Monte Gas/Petroleum Cooking Oil Obsecribe Colo	Owner's Name: Browning Branch Owner's Address: 4365 Arnold Avenue, Naples, FL 341 Owner's Contact: Greg Wishart 828-646-1470 or gw868808@gmail.com How Long since Last Rainfall: Baining Now Overa's Address: 4365 Arnold Avenue, Naples, FL 341 Image: Contact: Greg Wishart 828-646-1470 or gw868808@gmail.com Intermittent (Occasional) Image: Contact: Greg Wishart 828-646-1470 or gw868808@gmail.com Intermittent (Occasional) Image: Contact: Greg Wishart 828-646-1470 or gw868808@gmail.com Intermittent (Occasional) Image: Contact: Greg Wishart 828-646-1470 or gw868808@gmail.com Intermittent (Occasional) Image: Contact: Greg Wishart 828-646-1470 or gw868808@gmail.com Intermittent (Occasional) Image: Contact: Greg Wishart 828-646-1470 or gw868808@gmail.com Intermittent (Occasional) Image: Contact: Greg Wishart 828-646-1470 Potential for Discharge or Flow: Split Gutter Strem Contact Body Intermittent (Occasional) Split System Ditch Strem Matter Body Wetland Split System Other: Other: Other: Other: 'Add descriptions of discharge/source and attach to this form Other: Other: Other:	erty/Address: 74 Katka Loop, Waynesville, NC 2	3786
Owner's Contact: Greg Wishart 828-646-1470 or gw868808@gmail.com How Long since Last Rainfall: Solid (Continuous) Intermittent (Occasional) Raining Now O-2 Days 3 or more Days Pulsing (Fluctuating) Transitory (Prior Spill) If possible, identify the source of the discharge* Potential for Discharge to enter into: Pilpe Outfall Gutter Shafary Wastewater Ditch Wetland Storm Drain Wetland Storm Sewer Other: Storm Drain Other: Max a photo taken? [? Yes] No thyes, attach photos. Direct Connection to pipe/inlet? Yes [? No Was a photo taken? [? Yes] No ther: [? Opearue Sheen Gray (2) Describe Odor: [? Opearue Sheen Gray [? Other: [? Opearue Sheen Gray (2) Describe Clarity: [? Oleacribe Clarity: [? Opearue Sheen Gray [? Osershe Clor: Red Yellow Brown Green Gray White Other: No flow observed (2) Describe Clor: [? Gescribe Clor: [? Glass/Petroleum Cooking Oil [? Other: No flow observed (2) Describe Clor: [? Glastales: <td< td=""><td>Owner's Contact: Greg Wishart 828-646-1470 or gw868808@gmail.com How Long since Last Rainfall: Solid (Continuous) Intermittent (Occasional) Paining Now O-2 Days 3 or more Days Pulsing (Fluctuating) Transitory (Prior Spill) If possible, identify the source of the discharge* Potential for Discharge to enter Into: Stream/Water Body Santary Wastewater Ditch Wetland Stream/Water Body Storm Sewer Other: Storm Drain 'Add descriptions of discharge/source and attach to this form Other: Was a photo taken? ['Yes] No If yes, attach photos. Direct Connection to pipe/inlet? Yes ['No Was a photo taken? ['Yes] No If yes, attach photos. (2) Describe Odor: ['One] Musty Rotten Eggs (Sulphur) Rancid/Sour Milk Sewage Gas/Petroleum Cooking Oil Other: </td><td></td><td></td></td<>	Owner's Contact: Greg Wishart 828-646-1470 or gw868808@gmail.com How Long since Last Rainfall: Solid (Continuous) Intermittent (Occasional) Paining Now O-2 Days 3 or more Days Pulsing (Fluctuating) Transitory (Prior Spill) If possible, identify the source of the discharge* Potential for Discharge to enter Into: Stream/Water Body Santary Wastewater Ditch Wetland Stream/Water Body Storm Sewer Other: Storm Drain 'Add descriptions of discharge/source and attach to this form Other: Was a photo taken? ['Yes] No If yes, attach photos. Direct Connection to pipe/inlet? Yes ['No Was a photo taken? ['Yes] No If yes, attach photos. (2) Describe Odor: ['One] Musty Rotten Eggs (Sulphur) Rancid/Sour Milk Sewage Gas/Petroleum Cooking Oil Other:		
How Long since Last Rainfall: Nature of Discharge or Flow: Baining Now O -2 Days 3 or more Days Potising (Fluctuating) Transitory (Prior Spit!) If possible, identify the source of the discharge* Potential for Discharge to enter into: Pipe Outfall Gutter Sanitary Wastewater Ditch Stream/Water Body Stream/Water Body Storm Sewer Other: 'Add descriptions of discharge/source and attach to this form Other: 'Add descriptions of discharge/source and attach to this form Other: 'Add descriptions of discharge/source and attach to this form Other: 'Add descriptions of discharge/source and attach to this form Other: 'Source Connection to pipe/inlet? Yes 'None Musty Rotten Eggs (Sulphur) Sewage Gas/Petroleum Cooking Oil 'Other: Cloudy Opaque Sheen 'Sourbe Color: Red Yellow Brown 'Garage Sewage Tissue Oil Sheen Suds Scum Inst Muni N 'Solds/Floatables: Garbage Sewage Tissue Oil Sheen	How Long since Last Rainfall: Nature of Discharge or Flow: Raining Now 0-2 Days 3 or more Days Pulsing (Fluctuating) Intermittent (Occasional) If possible, identify the source of the discharge* Potential for Discharge to enter into: Pulsing (Fluctuating) Transitory (Prior Spill) If possible, identify the source of the discharge* Potential for Discharge to enter into: Potential for Discharge to enter into: If pipe Outfall Gutter Stream/Water Body Sainary Wastewater Oitch Storm Drain Add descriptions of discharge/source and attach to this form Other:		
How Long since Last Rainfall: <pre> Solid (Continuous)</pre> Intermittent (Occasional) Pulsing (Fluctuating) Transitory (Prior Spill) Transitory (Prior Spill) Potential for Discharge to enter into: Pipe Outfall Gutter Septic System Spill Storm Sewer Other: Storm Drain *Add descriptions of discharge/source and attact to this form Other: Add descriptions of discharge/source and attact to this form Other: * No Storm Sewer Other: * Yes No Direct Connection to pipe/inlet? Yes No Storm Drain * Add descriptions of discharge/source and attact to this form Other: * Yes No Storm Drain * Add descriptions of discharge/source and attact to this form Other: * Yes No Storm Drain * Add descriptions of discharge/source and attact to this form Other: * Yes No Prescribe Color:	How Long since Last Rainfall:		
Raining Now 0-2 Days 3 or more Days Continuous) Intermittent (Occasional) Pulsing (Fluctuating) Transitory (Prior Spill) If possible, identify the source of the discharge* Potential for Discharge to enter into: Pipe Outfall Gutter Sanitary Wastewater Ditch Storm Sewer Other: * Add descriptions of discharge/source and attach to this form Other: Was water flow observed? Yes None Musty Bearbe Connection to pipe/inlet? Yes Observibe Clarity: Cooking Oil Clear Cloudy Opaque Sheen Garbage Saskarpercleum Cloudy Opaque Solids/Floatables: Garbage Garbage Sewage Solids/Floatables: Garbage Outrall Location: Removed Follow up Investigation Within Town Limits?: Y / N Flow: Flow up Investigation Solids/Floatables: Cloartiny: Solids/Floatables: Outrall Location: Removed Within Town Limits?:	Raining Now O-2 Days 3 or more Days Solid (Continuous) Intermittent (Occasional) Pulsing (Fluctuating) Transitory (Prior Spill) If possible, identify the source of the discharge* Potential for Discharge to enter into: Potential for Discharge to enter into: Pipe Outfall Gutter Stream/Water Body Santary Wastewater Ditch Stream/Water Body Storm Sewer Other: Storm Drain *Add descriptions of discharge/source and attach to this form Other: Was a photo taken? [Yes] No If yes, attach photos. Direct Connection to pipe/inlet? Yes [No Was a photo taken? [Yes] No If yes, attach photos. (2) Describe Odor: [None Musty Rotten Eggs (Sulphur) Rancid/Sour Milk Swage Gas/Petroleum Cooking Oil Other:	Long since Last Rainfall:	
If possible, identify the source of the discharge* Potential for Discharge to enter into: Pipe Outfall Gutter Sanitary Wastewater Ditch Storm Sewer Other: * Add descriptions of discharge/source and attach to this form Other: Was water flow observed? Yes None Musty Becribe Color: Operation of Discharge (Sulphur) Red Yes Obscribe Clarity: Cloudy Clear Cloudy Opaque Sheen Brown Green Gray Other: None Musty Red Yellow Brown Green Gray Opaque Storidis/Floatables: Green Garbage Sewage Sewage Tissue Oil Sheen Suds Store Upstream/Source Origin/Land Use: Forest ZAg Pollow up Investigation Verbal Warning Pollow up Investigation Verbal Warning Follow up Investigation Within Town Limits?: Y / N FileD ANALYSIS: Wit	If possible, identify the source of the discharge* Potential for Discharge to enter into: Pipe Outfall Gutter Sanitary Wastewater Ditch Storm Sewer Other: ''Add descriptions of discharge/source and attach to this form Other: Was water flow observed? Yes Direct Connection to pipe/inlet? Yes None Musty Clear Cloudy Opaque Sheen Gray Other: Cloudy Opaque Sheen Gray (2) Describe Clarity: Cloudy Cloudy Opaque Brewage Gas/Petroleum Cooking Oil Other: Red Yellow Brown Green Gray Other: Glearbage Sewage Sewage Sourde Clarity: Cloudy Opaque Brown Green Gray White Other: No flow observed (2) Solids/Floatables: Garbage Garbage Sewage Tissue		
Pipe Outall Gutter Stream/Water Body Sanitary Wastewater Ditch Wetland Soptic System Spill Storm Drain 'Add descriptions of discharge/source and attach to this form Other: Other: 'Add descriptions of discharge/source and attach to this form Other: Other: 'Add descriptions of discharge/source and attach to this form Other: Other: Was water flow observed? Yes No Was a photo taken? [? Yes] No If yes, attach photos. Direct Connection to pipe/inlet? Yes No Was a photo taken? [? Yes] No If yes, attach photos. (2) Describe Odor:	Pipe Outall Gutter Pipe Outall Gutter Sanitary Wastewater Ditch Storm Sewer Other: Add descriptions of discharge/source and attach to this form Other: Was water flow observed? Yes Direct Connection to pipe/inlet? Yes None Musty Bescribe Odor: Obter: None Musty Gas/Petroleum Cooking Oil Obscribe Clarity: Cloudy Opaque Sheen Red Yellow Brown Green Gray Oil Sheen Q: Describe Color: Sewage Red Yellow Brown Green Gray White Yother: No flow observed (2) Describe Color: Brown Green Gray White Other: No flow observed Oil Sheen (2) Solids/Floatables: Ag (2) Rec Garbage Sewage Sewage Tissue Olis Neen Suds		
Sanitary Wastewater Ditch Sanitary Wastewater Ditch Soptic System Spill Storm Sewer Other: 'Add descriptions of discharge/source and attach to this form Other: Was water flow observed? Yes Direct Connection to pipe/inlet? Yes (2) Describe Odor: Was a photo taken? None Musty Boscribe Clarity: Cloudy Clear Cloudy Opaque Sheen Red Yellow Brown Green Glarbage Sewage Sewage Tissue Other: None Red Yellow Brown Green Greap Other: No flow observed Other: No flow observed Solids/Floatables: Garbage Sewage Disecribe Upstream/Source Origin/Land Use: Forest Ø Ag Ø Rec Follow up Investigation Within Town Limits?: Y / N FleLD ANALYSIS: Vithin Town Limits?: Y / N FiELD ANALYSIS: Soli	Sanitary Wastewater Ditch Sanitary Wastewater Ditch Soptic System Splil Storm Sewer Other: 'Add descriptions of discharge/source and attach to this form Other: Was water flow observed? Yes No Direct Connection to pipe/Inlet? Yes No (2) Describe Odor:	ssible, identify the source of the discharge*	Potential for Discharge to enter into:
Septic System Spill Storm Sewer Other: Add descriptions of discharge/source and attach to this form Other: Was water flow observed? Yes Direct Connection to pipe/inlet? Yes None Musty Severise Odor: None Musty Severise Clarity: Clear Cloudy Opaque Sheen Gray (2) Describe Color: Clear Cloudy Opaque Sheen Gray Other: None Brown Green Gray (2) Describe Color: Gray Clear Cloudy Opaque Sheen Gray Other: No flow observed Outhor: No flow observed Outhor: Solids/Floatables: Garbage Garbage Sewage Tissue Oll Sheen Sudditional Information to assist in the Investigation (Vegetation Impacts?): Describe Upstream/Source Origin/Land Use: Forest [Ag [Pero] Farmstd [Com] Ind] Vac] Inst] Muni] N </td <td>Septic System Spill Storm Sewer Other: 'Add descriptions of discharge/source and attach to this form Other: Was water flow observed? Yes No Direct Connection to pipe/inlet? Yes No (2) Describe Odor: None Musty Rotten Eggs (Sulphur) Rancid/Sour Milk Sewage Gas/Petroleum Cooking Oil Other: </td> <td></td> <td>Stream/Water Body</td>	Septic System Spill Storm Sewer Other: 'Add descriptions of discharge/source and attach to this form Other: Was water flow observed? Yes No Direct Connection to pipe/inlet? Yes No (2) Describe Odor: None Musty Rotten Eggs (Sulphur) Rancid/Sour Milk Sewage Gas/Petroleum Cooking Oil Other:		Stream/Water Body
□ Septic System □ Spill □ Storm Sewer □ Other: · Add descriptions of discharge/source and attach to this form □ Other: Was water flow observed? □ Yes □ Direct Connection to pipe/inlet? □ Yes ○ None □ Musty □ Storm Drain □ Other: ○ None □ Musty □ Secribe Odor: □ ○ Direct Connection to pipe/inlet? □ Yes ○ None □ Musty □ Secribe Odor: □ ○ Discribe Odor: □ ○ Discribe Clarity: □ Cooking Oil □ Clear □ Cloudy □ Opaque □ Brown □ Green □ Gray □ White □ Other: No flow observed (2) Solids/Floatables: □ ○ Oli Sheen □ Studs □ Garbage □ Sewage □ Tissue ○ Oli Sheen □ Studs □ Com □ Garbage □ Sewage □ Tissue ○ Oli Sheen □ Studs □ Com □ Ind □ Vac □ Inst □ Muni □ N Additional Information to assist in the Investigation (Vegetation Impacts?): □ □ □ Direct ⊡ Ag □ Rec □ Farmstd □ Com □ Ind □	□ Septic System □ Spill □ Storm Sewer □ Other:	anitary Wastewater	☐ Wetland
Storn Sewer □ Other: * Add descriptions of discharge/source and attach to this form □ Other: Was water flow observed? □ Yes □ No Direct Connection to pipe/inlet? □ Yes □ No (2) Describe Odor: □ □ Other: □ ② None □ Musty □ Rotten Eggs (Sulphur) □ Rancid/Sour Milk □ Sewage □ Gas/Petroleum □ Cooking Oil □ Other: (2) Describe Clarity: □ Clear □ Cloudy □ Opaque □ Sheen □ Gray (2) Describe Color: □ Red □ Yellow □ Brown □ Green □ Gray □ White □ Other: No flow observed (2) Describe Color: □ Green □ Gray □ White □ Other: No flow observed (2) Describe Color: □ Green □ Gray □ White □ Other: No flow observed (2) Solids/Floatables: □ Garbage □ Sewage □ Tissue □ Oil Sheen □ Suds □ Com □ Ind □ Vac □ Inst □ Muni □ N Additional Information to assist in the Investigation (Vegetation Impacts?): □ □ □ Describe Upstream/Source Origin/L	Stom Sewer □ Unter: □ Other: □ * Add descriptions of discharge/source and attach to this form □ Other: □ Was water flow observed? □ Yes □ No Was a photo taken? □ Yes □ No If yes, attach photos. Direct Connection to pipe/inlet? □ Yes □ No Was a photo taken? □ Yes □ No If yes, attach photos. (2) Describe Odor: □ □ Musty □ Rotten Eggs (Sulphur) □ Rancid/Sour Milk □ Sewage □ Gas/Petroleum □ Cooking Oil □ Other:	eptic System	
Was water flow observed? Yes No Direct Connection to pipe/inlet? Yes No Was a photo taken? Yes No If yes, attach photos. (2) Describe Odor: Musty Rotten Eggs (Sulphur) Rancid/Sour Milk Sewage Gas/Petroleum Cooking Oil Other:	Was water flow observed? Yes No Direct Connection to pipe/inlet? Yes No Was a photo taken? Yes No If yes, attach photos. (2) Describe Odor: Musty Rotten Eggs (Sulphur) Rancid/Sour Milk Sewage Gas/Petroleum Cooking Oil Other: (2) Describe Clarity: Cloudy Opaque Sheen Gray (2) Describe Color: Cloudy Opaque Sheen Gray (2) Describe Color: Cloudy Opaque Sheen Gray (2) Describe Color: Cloudy Opaque Sheen Gray (2) Solids/Floatables: Garbage Tissue Oil Sheen Suds Scum Iron Sheen Unkr Additional Information to assist in the Investigation (Vegetation Impacts?):	torm Sewer	-
Direct Connection to pipe/inlet? Yes No Was a photo taken? Yes No If yes, attach photos. (2) Describe Odor:	Direct Connection to pipe/inlet? Yes No Was a photo taken? Yes No If yes, attach photos. (2) Describe Odor: Musty Rotten Eggs (Sulphur) Rancid/Sour Milk Sewage Gas/Petroleum Cooking Oil Other:	descriptions of discharge/source and attach to this form	Other:
Direct Connection to pipe/inlet? Yes No (2) Describe Odor:	Direct Connection to pipe/inlet? Yes No (2) Describe Odor: None Musty Rotten Eggs (Sulphur) Rancid/Sour Milk Sewage Gas/Petroleum Cooking Oil Other:	water flow observed? Yes Vo	Was a photo taken? I Yes I No If yes, attach photos.
None Musty Rotten Eggs (Sulphur) Rancid/Sour Milk Sewage Gas/Petroleum Cooking Oil Other: (2) Describe Clarity: Cloudy Opaque Sheen Gray (2) Describe Color: Red Yellow Brown Green Gray White Other: No flow observed (2) Solids/Floatables: Garbage Sewage Tissue Oil Sheen Suds Scum Iron Sheen Unkno Additional Information to assist in the Investigation (Vegetation Impacts?):	None Musty Rotten Eggs (Sulphur) Rancid/Sour Milk Sewage Gas/Petroleum Cooking Oil Other:	ct Connection to pipe/inlet? Yes INO	
Sewage Gas/Petroleum Cooking Oil Other: (2) Describe Clarity: Cloudy Opaque Sheen Gray (2) Describe Color: Red Yellow Brown Green Gray White Other: No flow observed (2) Solids/Floatables: Garbage Sewage Tissue Oil Sheen Suds Scum Iron Sheen Unknow Additional Information to assist in the Investigation (Vegetation Impacts?): Describe Upstream/Source Origin/Land Use: Forest ZAg Z Rec Farmstd Com Ind Vac Inst Muni N Follow up inspection: 7 Days NOV Issued: Yes No (circle) Verbal Warning FileLD ANALYSIS: Vithin Town Limits?: Y / N Odor: N/A Solids/Floatables: N/A Flow: N/A Odor: N/A Solids/Floatables: N/A Flow: N/A Odor: N/A Solids/Floatables: N/A Flow: N/A Other: N/A Source Confirmed? Y / N Source Confirmed? Y / N	Sewage Gas/Petroleum Cooking Oil Other: (2) Describe Clarity: Cloudy Opaque Sheen Gray (2) Describe Color: Red Yellow Brown Green Gray White Other: No flow observed (2) Solids/Floatables: Garbage Sewage Tissue Oil Sheen Suds Scum Iron Sheen Unkr Additional Information to assist in the Investigation (Vegetation Impacts?): Describe Upstream/Source Origin/Land Use: Forest ZAg Z Rec Farmstd Com Ind Vac Inst Muni Follow up inspection: 7 Days NOV Issued: Yes No (circle) Verbal Warnin Follow up Investigation Within Town Limits?: Y / N Y / N FIELD ANALYSIS: Verbal Warnin Odor: N/A Solids/Floatables: N/A Flow: N/A Clarity: Sheen/Scum: Source Confirmed? Y / I Color: Condition of Vegetation: Good Direct Connection? Y / I		
(2) Describe Clarity: Clear Cloudy Opaque Sheen Gray (2) Describe Color: Red Yellow Brown Green Gray White Other: No flow observed (2) Solids/Floatables: Garbage Sewage Tissue Oil Sheen Suds Scum Iron Sheen Unknow Additional Information to assist in the Investigation (Vegetation Impacts?): Describe Upstream/Source Origin/Land Use: Forest Ag Rec Farmstd Com Ind Vac Inst Muni N Follow up inspection: 7 Days NOV Issued: Yes No (circle) Verbal Warning Follow up Investigation Within Town Limits?: Y / N FIELD ANALYSIS: Vithin Town Limits?: Y / N Odor: N/A Solids/Floatables: N/A Flow: N/A Oldor: N/A Solids/Floatables: N/A Flow: N/A	(2) Describe Clarity: □ Cloudy □ Opaque □ Sheen □ Gray (2) Describe Color: □ Red □ Yellow □ Brown □ Green □ Gray □ White ☑ Other: No flow observed (2) Solids/Floatables: □ Garbage □ Sewage □ Tissue □ Oil Sheen □ Suds □ Scum □ Iron Sheen ☑ Unkr Additional Information to assist in the Investigation (Vegetation Impacts?): □ □ □ □ □ □ Pescribe Upstream/Source Origin/Land Use: □ Forest ☑ Ag ☑ Rec □ Farmstd □ Com □ Ind □ Vac □ Inst □ Muni □ □ Follow up Investigation Outrall Location: <i>Removed</i> Within Town Limits?: Y / N FIELD ANALYSIS: □ Odor: N/A Solids/Floatables: N/A Flow: N/A Quarity: Sheen/Scum: □ □ Source Confirmed? Y / I □ □ □ Color: □ Condition of Vegetation: □ Good □ Direct Connection? Y / I □	one 🗌 Musty	
Clear Cloudy Opaque Sheen Gray (2) Describe Color: Red Yellow Brown Green Gray White Other: No flow observed (2) Solids/Floatables: Garbage Sewage Tissue Oil Sheen Suds Scum Iron Sheen Unknow Additional Information to assist in the Investigation (Vegetation Impacts?): Describe Upstream/Source Origin/Land Use: Forest Ag Rec Farmstd Com Ind Vac Inst Muni N Follow up inspection: 7 Days NOV Issued: Yes No (circle) Verbal Warning Follow up Investigation Within Town Limits?: Y / N FIELD ANALYSIS: Vithin Town Limits?: Y / N Odor: N/A Solids/Floatables: N/A Flow: N/A Clarity: Sheen/Scum: Source Confirmed? Y / N	Clear Cloudy Opaque Sheen Gray (2) Describe Color: Red Yellow Brown Green Gray White Other: No flow observed (2) Solids/Floatables: Garbage Sewage Tissue Oil Sheen Suds Scum Iron Sheen Unkr Additional Information to assist in the Investigation (Vegetation Impacts?):	ewage Gas/Petroleum	Cooking Oil Other:
(2) Describe Color: Red Yellow Brown Green Gray White Other: No flow observed (2) Solids/Floatables: Garbage Sewage Tissue Oil Sheen Suds Scum Iron Sheen Unknow Additional Information to assist in the Investigation (Vegetation Impacts?): Describe Upstream/Source Origin/Land Use: Forest Follow up inspection: 7 Days NOV Issued: Yes Nov Circle) Verbal Warning Follow up Investigation Within Town Limits?: Outfall Location: Removed Vithin Town Limits?: Y / N FIELD ANALYSIS: Solids/Floatables: Odor: N/A Flow: N/A Clarity: Sheen/Scum: Source Confirmed? Y / N	(2) Describe Color: Red Yellow Brown Green Garbage Sewage Tissue Oil Sheen Sudids/Floatables: Garbage Sewage Tissue Oil Sheen Suds Scum Additional Information to assist in the Investigation (Vegetation Impacts?): Describe Upstream/Source Origin/Land Use: Forest Ø Ag Ø Rec Follow up inspection: 7 Days NOV Issued: Yes No (circle) Verbal Warnin Follow up Investigation Outfall Location: Removed Within Town Limits?: Y / N FIELD ANALYSIS: Solids/Floatables: Odor: N/A Solids/Floatables: Odor: N/A Sheen/Scum: Color: Condition of Vegetation: Good Direct Connection? Y / I		
Red Yellow Brown Green Gray White Other: No flow observed (2) Solids/Floatables: Garbage Sewage Tissue Oil Sheen Suds Scum Iron Sheen Unknow Additional Information to assist in the Investigation (Vegetation Impacts?):	Red Yellow Brown Green Gray White Other: No flow observed (2) Solids/Floatables: Garbage Sewage Tissue Oil Sheen Suds Scum Iron Sheen Unkr Additional Information to assist in the Investigation (Vegetation Impacts?):		paque Sheen Gray
(2) Solids/Floatables: Garbage Sewage Tissue Oil Sheen Suds Scum Iron Sheen Unknown of the second	(2) Solids/Floatables: Garbage Sewage Tissue Oil Sheen Suds Scum Iron Sheen Unkr Additional Information to assist in the Investigation (Vegetation Impacts?):		Do During Don No flow observed
Garbage Sewage Tissue Oil Sheen Suds Scum Iron Sheen Unknown Additional Information to assist in the Investigation (Vegetation Impacts?):	Garbage □ Sewage □ Tissue □ Oil Sheen □ Suds □ Scum □ Iron Sheen □ Unkr Additional Information to assist in the Investigation (Vegetation Impacts?):		Gray White Other: No now observed
Additional Information to assist in the Investigation (Vegetation Impacts?): Describe Upstream/Source Origin/Land Use: Forest @ Ag @ Rec @ Farmstd @ Com @ Ind @ Vac @ Inst @ Muni @ N Follow up inspection: 7 Days NOV Issued: Yes No (circle) Verbal Warning Follow up Investigation Outfall Location: Removed Within Town Limits?: Y / N FIELD ANALYSIS: Odor: N/A Solids/Floatables: N/A Flow: N/A Clarity: Sheen/Scum: Source Confirmed? Y / N	Additional Information to assist in the Investigation (Vegetation Impacts?): Describe Upstream/Source Origin/Land Use: Forest ☑ Ag ☑ Rec ☐ Farmstd ☐ Com ☐ Ind ☐ Vac ☐ Inst ☐ Muni ☐ Follow up inspection: 7 Days NOV Issued: Yes No (circle) Verbal Warnin Outfall Location: Removed Vithin Town Limits?: Y / N FIELD ANALYSIS: Solids/Floatables: N/A Odor: N/A Solids/Floatables: N/A Clarity: Sheen/Scum: Source Confirmed? Y / I Color: Condition of Vegetation: Good Direct Connection? Y / I		
Describe Upstream/Source Origin/Land Use: Forest Ag Rec Farmstd Com Ind Vac Inst Muni M Follow up inspection: 7 Days NOV Issued: Yes No (circle) Verbal Warning Follow up Investigation Outfall Location: Removed Within Town Limits?: Y / N FIELD ANALYSIS: Odor: N/A Solids/Floatables: N/A Flow: N/A Clarity: Sheen/Scum: Source Confirmed? Y / N	Describe Upstream/Source Origin/Land Use: Forest Ag Rec Farmstd Com Ind Vac Inst Muni Follow up inspection: 7 Days NOV Issued: Yes No (circle) Verbal Warnin Follow up Investigation Outfall Location: Removed Within Town Limits?: Y / N FIELD ANALYSIS: Odor: N/A Solids/Floatables: N/A Flow: N/A Clarity: Sheen/Scum: Source Confirmed? Y / I Color: Voltion of Vegetation: Good Direct Connection? Y / I		
Follow up inspection: 7 Days NOV Issued: Yes No (circle) Verbal Warning Follow up Investigation Outfall Location: <u>Removed</u> Within Town Limits?: Y / N FIELD ANALYSIS: Odor: N/A Solids/Floatables: N/A Flow: N/A Odor: N/A Solids/Floatables: N/A Flow: N/A Clarity: Sheen/Scum: Source Confirmed? Y / N	Follow up inspection: 7 Days NOV Issued: Yes No (circle) Verbal Warnin Follow up Investigation Outfall Location: <u>Removed</u> Within Town Limits?: Y / N FIELD ANALYSIS: Odor: N/A Solids/Floatables: N/A Flow: N/A Odor: N/A Solids/Floatables: N/A Flow: N/A Clarity: Sheen/Scum: Source Confirmed? Y / I Color: Condition of Vegetation: Good Direct Connection? Y / I		
Follow up Investigation Outfall Location: Removed Within Town Limits?: Y / N FIELD ANALYSIS: Solids/Floatables: N/A Odor: N/A Solids/Floatables: N/A Clarity: Sheen/Scum: Source Confirmed? Y / N	Follow up Investigation Within Town Limits?: Y / N Outfall Location: Removed Within Town Limits?: Y / N FIELD ANALYSIS: Solids/Floatables: N/A Odor: N/A Solids/Floatables: N/A Clarity: Sheen/Scum: Source Confirmed? Y / I Color: Condition of Vegetation: Good	cribe Upstream/Source Origin/Land Use: Forest PAg	
Outfall Location: Removed Within Town Limits?: Y / N FIELD ANALYSIS: Odor: N/A Solids/Floatables: N/A Odor: N/A Solids/Floatables: N/A Flow: N/A Clarity: Sheen/Scum: Source Confirmed? Y / N	Outfall Location: Removed Within Town Limits?: Y / N FIELD ANALYSIS: Odor: N/A Flow: N/A Odor: N/A Solids/Floatables: N/A Flow: N/A Clarity: Sheen/Scum: Source Confirmed? Y / I Color: Condition of Vegetation: Good Direct Connection? Y / I	ow up inspection: 7 Days	NOV Issued: Yes No (circle) Verbal Warning
Outfall Location: Removed Within Town Limits?: Y / N FIELD ANALYSIS: Odor: N/A Solids/Floatables: N/A Odor: N/A Solids/Floatables: N/A Flow: N/A Clarity: Sheen/Scum: Source Confirmed? Y / N	Outfall Location: Removed Within Town Limits?: Y / N FIELD ANALYSIS: Odor: N/A Flow: N/A Odor: N/A Solids/Floatables: N/A Flow: N/A Clarity: Sheen/Scum: Source Confirmed? Y / I Color: Condition of Vegetation: Good Direct Connection? Y / I		
Oddrain Excellent Within Town Enhists Trive FIELD ANALYSIS: Odor: N/A Solids/Floatables: N/A Flow: N/A Odor: N/A Clarity: Sheen/Scum: Source Confirmed? Y / N	FIELD ANALYSIS: Odor: N/A Solids/Floatables: N/A Flow: N/A Clarity: Sheen/Scum: Source Confirmed? Y / Color: Color: Condition of Vegetation: Good Direct Connection? Y / I	Demand	Four Limite2: X/N
Odor: N/A Solids/Floatables: N/A Flow: N/A Clarity: Sheen/Scum: Source Confirmed? Y / N	Odor: N/A Solids/Floatables: N/A Flow: N/A Clarity: Sheen/Scum: Source Confirmed? Y / Source Confirmed? Y / Color: Condition of Vegetation: Good Direct Connection? Y / I		Town Linnis?. T7 N
Clarity: Sheen/Scum: Source Confirmed? Y / N	Clarity: Sheen/Scum: Source Confirmed? Y / Color: Condition of Vegetation: Good Direct Connection? Y / I	Collidar	Floatables: N/A Flow: N/A
	Color: Condition of Vegetation: Good Direct Connection? Y / I	19/A	
			on of Vegetation: Good Direct Connection? Y / N
Comments: The pipe was removed, the area is covered with straw	Comments: The pipe was removed, the area is covered with straw DATE: 10/19/2021 Inspection Name Olga Grooman,	Clarity: Sheen Color: Condit Comments: The pipe was removed, the area is cover	Scum: on of Vegeta ed with straw

Description of the issue/comments:

Tuesday, 10/12/2021. Olga and Byron met with Greg Wishart on site and located one outfall. Greg admitted that his crew put it in from the springhead for the outflow. He said that it did not discharge any sediment. The outfall was not flowing at the time of the site visit. Verbal warning issued to the contractor. He will remove the connection within 2 days.

Wednesday, 10/13/2021. Mr. Wishart confirmed to Byron by phone call that he removed the pipe and had the area seeded and covered with straw.

Tuesday, 10/19/2021. Olga and David went on site and confirmed that the pipe was removed and area was covered with straw. Pictures taken.

INSTRUCTIONS TO COMPLETE ILLICIT DISCHARGE REPORTING FORM

WHAT IS AN ILLICIT DISCHARGE:

An illicit discharge is any discharge into the storm sewer system that is not composed entirely of stormwater. Examples:

- Dry weather discharges of wastewater into the storm sewer system from illegal dumping; spills and other non-stormwater pollution sources
- Discharges of pollutants, contaminants or illicit materials into storm drainage/sewer systems (oil, grease, solvents, metals, nutrients, toxics, viruses, bacteria)
- Improper antifreeze, oil disposal from vehicle maintenance, service stations
- Vehicle washing wastewaters
- Autobody/repair facility waste waters
- Plating shop waste water
- Manufacturers waste water
- Private service agencies waste water
- Wholesale/retail est. waste water
- Sanitary wastewater/connections
- Mobile rug cleaning waste dumping
- Laundry waste waters
- Disposal of auto/household toxics
- Vehicular/accidental spills
- Dairy barn waste waters
- On-lot disposal system- sewage effluent

(1.) Property Owner Information:

Determine property owners name, if available, and street address of the discharge source in the event that follow-up action or elimination is required. If unable to determine owner, write in "undetermined".


(2.) Description of Discharge for source identification/verification.


- a. Odor: Determine which odors apply.
- b. Clarity: How clear is the discharge?
- c. Color: Discharge color and colors in swale, pipe, ditch, etc.(Document if red/green deficient)
- d. Solids/Floatables: Identify indicators of source.
 - Description of Solids/Floatables: . Iron vs. Oil Sheens:
 - Iron leaches from soils forming a breakable sheen on stagnant water surfaces when poked with a stick. Oil sheens will conform around and coat the surface of the stick.

WHAT IS NOT AN ILLICIT DISCHARGE:


The following non-stormwater discharges are not Illicit discharges:

- Discharges from firefighting activities
- Potable water sources including dechlorinated waterline and fire hydrant flushings
- Irrigation drainage
- Lawn watering
- Water from individual residential car washing
- Dechlorinated swimming pool discharges
- Water from crawl space pumps
- Uncontaminated water from foundation or footing drains
- Routine external building wash down which does not use detergents or other compounds
- Pavement wash waters where spills or leaks of toxic or hazardous materials have not occurred (unless spilled material has been removed) and where detergents are not used
- Air conditioning condensate
- Springs
- Uncontaminated groundwater















Subject: Re: Request for Public Information - "Pipe". #2

Date: Wed, 1 Dec 2021 10:11:17 -0500

From: Monroe Miller

- To: Byron Hickox

 bhickox@waynesvillenc.gov>, Elizabeth Teague <eteague@waynesvillenc.gov>
- CC: Rob Hites <rhites@waynesvillenc.gov>, Jesse Fowler <jfowler@waynesvillenc.gov>, Martha Sharpe Bradley <martha@sosharpe.com>, Olga Grooman <ogrooman@waynesvillenc.gov>, Greg Wishart <gw868808@gmail.com>

Ms. Teague and Mr. Hickox,

Thank you for having Olga Grooman send me the report of the ILLICIT DISCHARGE created by Greg Wishart of Browning Branch, LLC.

There are a couple of problems that need to be resolved, however.

First, the Date and Time Reported is incorrect. It was reported on 9/29/2021, not 10/11/2021. See the following email, with the original attachment attached to this email.

Subject: Request for Public Information, #11, Culverts placed on parcel 8604-94-6707 by Greg Wishart. Date: Wed, 29 Sep 2021 16:38:38 -0400

- From: Monroe Miller
- To: Elizabeth Teague <e teague@waynesvillenc.gov>, Byron Hickox <b hickox@waynesvillenc.gov>
- CC: Rob Hites <rhites@waynesvillenc.gov>, Jesse Fowler <jfowler@waynesvillenc.gov>, Esther Coulter <ecoulter@waynesvillenc.gov>, Ron Sneed <ronsneed@bellsouth.net>, Stephen Swanger <stephen@mslassoc.com>, Greg Wishart <gw868808@gmail.com>, JAMES WEAVER "KIRK" KIRKPATRICK the III <Kirk.Kirkpatrick@haywoodcountync.gov>, Chris Lee <cdlee@ncdot.gov>, Marek Hevier <mhevier@gmail.com>, Martha Bradley <martha@sosharpe.com>

Ms. Teague and Mr. Hickox,

Please see attached.

Monroe A. Miller, Jr.

I have included a marked up copy of the report that Olga Grooman sent to me (1_of_2.pdf, and 2_of_2.pdf). See attached and please refer to the scanned attachment for the following:

- My initial complaint, on 9/29/2021, referred to two (2) culverts being placed on the adjacent property owners portion of the creek, not one. In the "Description of the issue/comments:", references are made twice to "the pipe".
- In the second pdf document supplied to me, (2_of_2.pdf), in the "Complaint" box, it states: "Two illegally connected outfalls ..."
- In the "Action" box in that same document, references are made to " ... located one outfall... ...the outfall... ...the pipe..."

This leads me to believe that only one of the two pipes was taken care of, not both of them. As I stated in my original complaint - "There are two (2) culverts, both located on the parcel 8604-94-6707. They are separated by a distance of about twenty (20) feet. The developer made an attempt to disguise these culverts. Both are located in dense vegetation."

Have Mr. Hickox go out again, re-inspect, and have Wishart take care of the second outfall. Upon completion, please have Olga Grooman send me a revised report.

Thank you, Monroe A. Miller, Jr.